#### **Open Source Next Generation Wildfire Models**

Funded by California Energy Commission – EPIC Program (CEC# EPC-18-026)

**CPUC – Policy + Innovation Coordination Group** September 23, 2020

#### David Saah, PhD, et al.

Principal Investigator

Professor, University of San Francisco Managing Principal, Spatial Informatics Group





# PREGENCE

Free and open access to the next generation of wildfire risk models for grid resiliency

nank You

### **Research Collaborators**













NCAR NATIONAL CENTER FOR ATMOSPHERIC RESEARCH









Lumen Energy Strategy









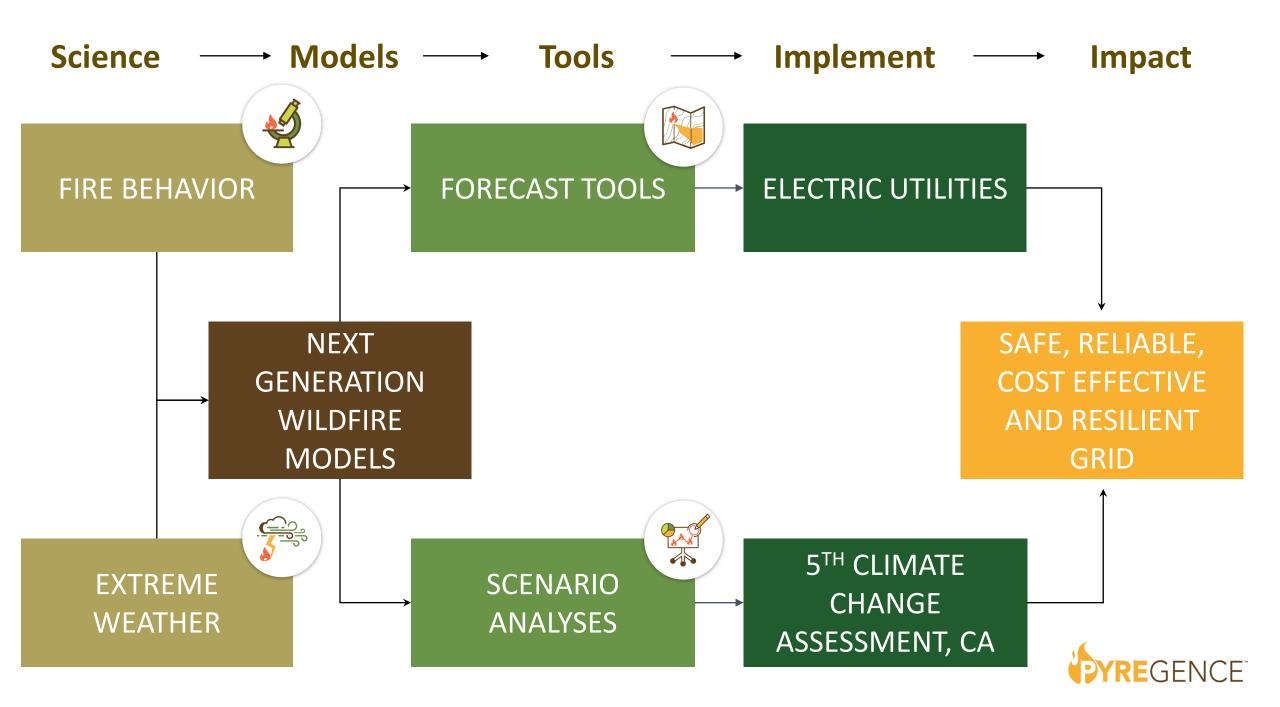




#### Collaborating across four workgroups

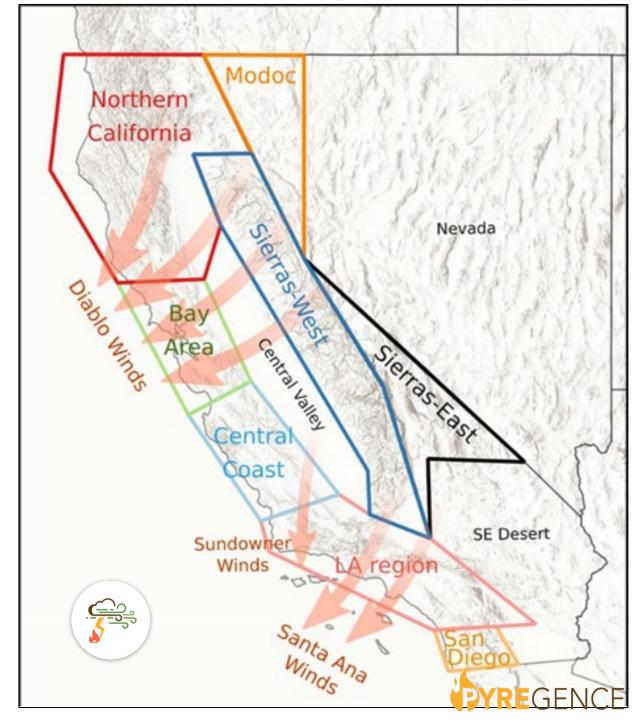






## What have we learned from wildfire ignition and spread risk analysis from the fires in 2018, 2019 and 2020?

- Defined eight different fire weather regions.
- Rapid fire growth is episodic with most fire growth occurring on a few days.
- Identified 1-3 large-scale weather patterns per region that set the stage for rapid fire growth.
- Also used fine-scale weather modeling to understand the mechanisms that created past extreme fires and identify spots prone to exceptionally high winds that have been problematic to the utility grid.
- Will be investigating spread characteristics associated with 2020 fires.



How are DACs and Low-Income community specific needs incorporated into wildfire modeling and management strategies?

- Developing improved near and long-term wildfire forecast models
- Including capability to assess potential wildfire consequences to utility assets, structures and communities (including DACs)
  - Wildfire damage
  - Air quality
- Free and open access to forecast tools

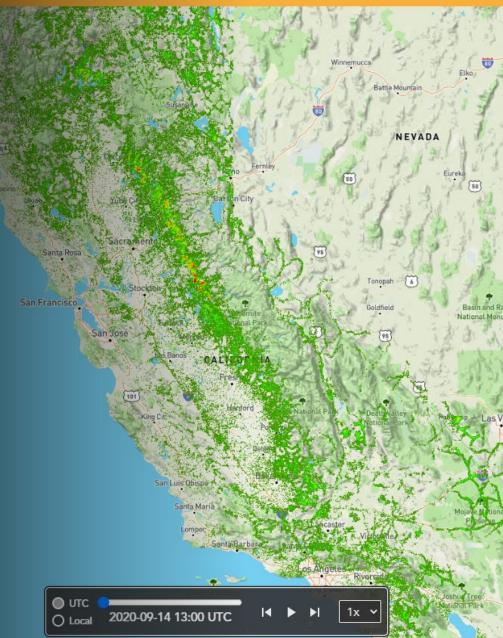
#### YREGENCE

HOME DATA FO

Fire Weather Active Fire Forecast Risk Foreca

What models and forecasting tools do regulators and utilities need, but are not available or readily used today?

- Accurate forecast models linked to easy to use tools that include:
  - 0-7 day fire-weather forecast situational awareness
  - Wildfire hazard and consequence mapping:
    - Active fire spread forecasts support tactical/operation decisions
    - Season fire forecasts workforce planning
    - Immediate future fire forecast (1 to 5 years) mitigation planning and budgeting
    - Long-term fire forecast (to end of century) vulnerability assessments



## Thank You

# PYREGENCE